

#### **Project Update**

# Southern NH Regional Water Interconnection Project Agreement Plaistow, NH April 15, 2019



## Agenda

- Background
- Summary of Intermunicipal Agreement
- Summary Project
- Interesting Facts
- Schedule Overview



### **Need for Project**

- Provide regional water supply solutions to southern NH communities between MWW and Plaistow.
- Solve MtBE Issue 56+ properties in Plaistow

   Groundwater contamination for 30 years
   Addresses MtBE contamination in Salem and Windham as well



## **Southern Interconnection Agreement**

- 7 Parties: MWW, Derry, Windham/PEU, Salem, HAWC, and Plaistow
- Defines:
  - Rights and responsibilities for each system
  - Water supply amounts
  - Infrastructure to be built and owned
  - Water metering and rates
- Term
  - Rates: Established through 2035
  - Agreement: through 2058 and renewable



# Southern Interconnection Agreement -Plaistow

• Water Recipients will convey water to Plaistow

- System is being designed for 570,000 gpd
- 100,000 gpd purchased for Plaistow currently
- Balance may be purchased later:
  - Phase I May 1, 2022
  - Phase II May 1, 2025

• Plaistow will own and operate pump station at Atkinson/Plaistow town line.



# Southern Interconnection Agreement -Plaistow

- Wholesale Water Rate to Plaistow
  = \$3.59/100 Cubic Feet (Ccf)
- Rate adjustments
  - 10 years MWW In-Town Rate
  - 11-15 years increases to Out of Town Rate
  - Years 15 + = Out of Town Rate



## **Regional Project By the Numbers**

- Approximately 25 miles between Londonderry/Derry (MWW) line to proposed Plaistow Tank
  - 70% of piping exists
  - 37,840 LF (7.2 miles) needed to fill gaps
- Up to 6 Metering Stations
- 4 New/Improved Pumping Stations
- 2 New Water Storage Tanks (Added storage = 1.4 MG)
- Chemical Feed
- 8 pressure zone changes through 6 communities



#### **Regional Project By the Numbers**

- Total Funding = \$26.9 Million
  - Total Funding in Plaistow ~ \$7 Million
- Each Community is Managing Projects
- 10 to 15 Potential Construction Contracts



#### Phase 1 Regional Water Improvements



#### **Plaistow Project By the Numbers**

- Pumping Station
- 9,800 feet of 12" Water Transmission Main
   –East Road and Sweet Hill Road
- 3,600 feet of 8" Water Transmission Main –Westville Road and Wentworth Avenue
- 400,000 gallon Water Storage Tank on Sweet Hill Rd
- 56+ MtBE Service Connections
- System start-up and flushing
- MSDC Purchase



# Plaistow Recommended Improvements

RWOOD

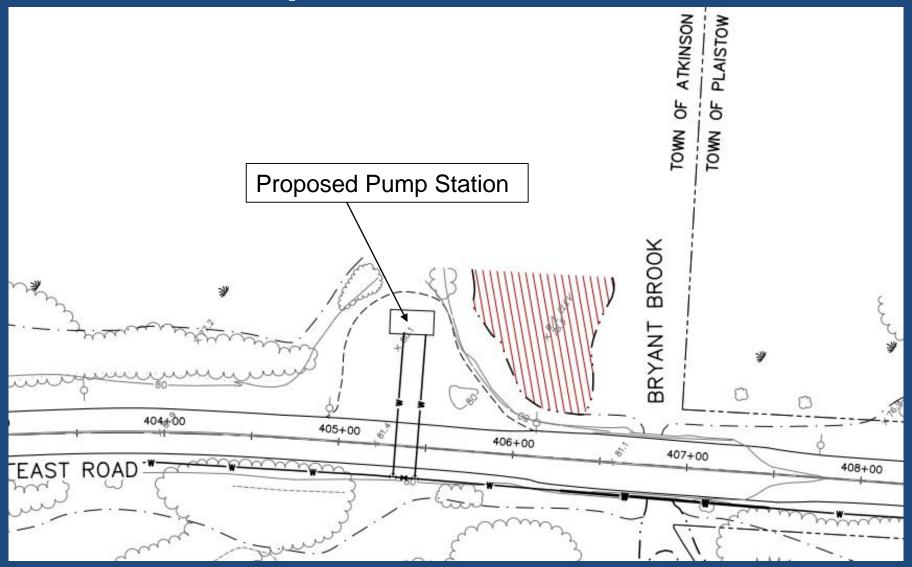


#### **Proposed Pump Station Aerial Sketch**





#### **Pump Station Site Sketch**





# Rockingham Road Pump Station Derry, NH





# Rockingham Road Pump Station Derry, NH



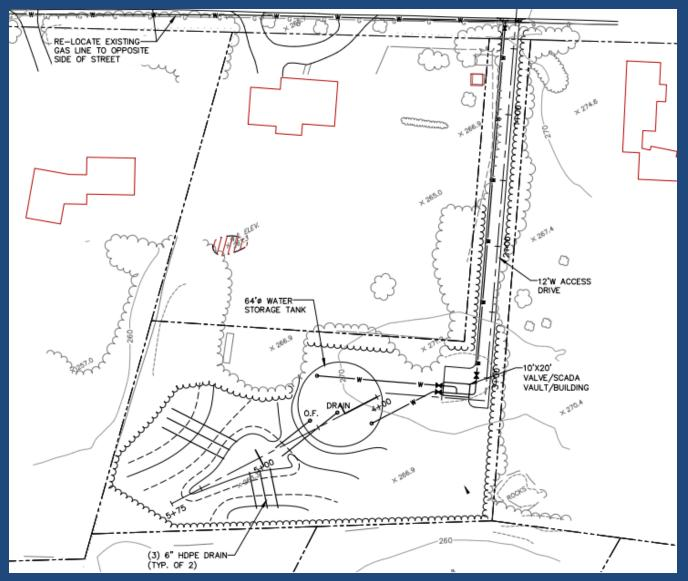


#### **Sweet Hill Tank Aerial Sketch**






#### **Sweet Hill Tank Progress Drawings**





# 300,000 Gallon Tank Newport, NH





#### **Next Steps - Plaistow**

- Finish 30% Design
- Begin Final Design
  - -Tank
  - -Pump Station
  - -Transmission Mains
  - -Services
- Technical Support (future)

   Water System Operations
   Water Rates and Ordinances



# Phase 1 Plaistow Schedule Southern NH Regional Water Improvements

- Design 2019
- Operations and Management 2019
- Construction Start 2020
  - Bidding Fall 2019 or Spring 2020
- System Online 2021 or 2022



#### John Ratigan Donahue, Tucker & Ciandella, PLLC



#### **Questions?**

